PAPER



Current trends and biases in groundwater modelling using the community-driven groundwater model portal (GroMoPo)

Daniel Zamrsky¹ Sacha Ruzzante² · Kyle Compare³ · Daniel Kretschmer^{4,5} · Sam Zipper^{6,7} · Kevin M. Befus⁸ · Robert Reinecke^{4,5} · Yara Pasner⁹ · Tom Gleeson² · Kristen Jordan⁶ · Mark Cuthbert¹⁰ · Anthony M. Castronova¹¹ · Thorsten Wagener⁴ · Marc F. P. Bierkens^{1,12}

Received: 13 June 2024 / Accepted: 25 February 2025 / Published online: 28 March 2025 © The Author(s) 2025

Abstract

Groundwater, Earth's largest nonfrozen freshwater reservoir, is vital for water supply security. Groundwater models help to manage complex domestic, agricultural, and industrial water demands while preserving ecosystem health under climate change. The community-driven groundwater model portal (GroMoPo) hosts groundwater model metadata to analyse biases and distribution of groundwater models. Over 450 models are currently featured on GroMoPo, with most models from high-GDP countries at local-to-regional scales. The GroMoPo initiative addresses current knowledge gaps and facilitates future collaboration and data sharing.

Keywords Groundwater models · History of hydrogeology · Groundwater statistics · Community · Database

Introduction

More than 99% of Earth's liquid freshwater is stored underground, making groundwater an essential freshwater resource worldwide (UN Water 2022). Globally, many communities, especially in rural environments, rely solely on groundwater as their drinking water supply (UN Water 2022). Additionally, many densely populated regions rely on groundwater for industrial and agricultural production (Lall et al. 2020). This dependency on groundwater resources is increasing over time and has already led to groundwater

Daniel Zamrsky d.zamrsky@uu.nl

- ¹ Department of Physical Geography, Utrecht University, Utrecht, The Netherlands
- ² Department of Civil Engineering and School of Earth and Ocean Sciences, University of Victoria, Victoria, Canada
- ³ Department of Earth, Ocean and Atmospheric Science, Florida State University, Tallahassee, FL, USA
- ⁴ Institute of Environmental Science and Geography, University of Potsdam, Potsdam, Germany
- ⁵ Institute of Geography, Johannes Gutenberg-University Mainz, Mainz, Germany
- ⁶ Kansas Geological Survey, University of Kansas, Lawrence, KS, USA

depletion in many areas, while many others are under threat (Bierkens and Wada 2019; Jasechko and Perrone 2021). In parallel, the number of local-to-regional-scale groundwater studies that focus on groundwater modelling has steadily increased over the past 40 years (Jia et al. 2020). This trend is likely to continue since groundwater models have become a commonly used tool across the hydrogeological community, partly driven by the proliferation of groundwater modelling codes, software packages, and advances in computing power. These models provide better understanding of spatiotemporal patterns of groundwater flow and quality and

- ⁷ Department of Geology, University of Kansas, Lawrence, KS, USA
- ⁸ Department of Geosciences, University of Arkansas, Fayetteville, AR, USA
- ⁹ University of California, Davis, USA
- ¹⁰ School of Earth and Environmental Sciences, Cardiff University, Cardiff, UK
- ¹¹ Consortium of Universities for the Advancement of Hydrologic Sciences, Inc, Arlington, USA
- ¹² Deltares, Unit Subsurface and Groundwater Systems, Utrecht, The Netherlands

interactions between groundwater and surface water. Furthermore, these models improve the fundamental mechanistic understanding of hydrologic systems, which can then be applied to real-time or forecasting operational decision support tools. However, this increasing number of groundwater models is accompanied by significant challenges.

Every groundwater model can provide valuable insights for local decision-makers and the wider groundwater community. The choices made while building a groundwater model include components that are subjective and driven by regional experience or schools of thought. This local knowledge comes into play because building a groundwater model involves simulating key processes that influence groundwater flow, as well as combining multiple input datasets, defining boundary conditions, and model validation with local observational data (Wagener et al. 2021). These choices and knowledge, which inform the hydrogeological conceptual model of the study area, are then embedded in the numerical implementation of the groundwater models and can also provide valuable insights for the wider groundwater modelling community. Yet local- and regional-scale groundwater models generally reach a small audience, and the knowledge contained within these studies is not efficiently shared across the groundwater modelling community. In contrast, the recent development of global groundwater models (de Graaf et al. 2017; Gleeson et al. 2021; Verkaik et al. 2024) has brought more attention to groundwater issues worldwide such as depletion and pollution (Lall et al. 2020). The missing link between global groundwater models and localto-regional-scale observations and model simulations has been identified as a limiting factor for the evaluation and improvement of these global groundwater models (de Graaf et al. 2017; Gleeson et al. 2021; Verkaik et al. 2024).

Biases in the geographical distribution of environmental studies have long been identified in environmental sciences. As early as 1896, the editors of the Botanical Gazette noted that botanical science "rests largely upon the results of researches carried on in the north temperate zone ... situated between the parallels of 40 and 55" (Editorials 1896). More recently, it has been noted that biases towards protected areas, the temperate zone, and wealthy countries potentially "limit the global relevance of ecological research" (Martin et al. 2012). Hydrological research similarly tends to concentrate in wealthier countries and the temperate climate zone (Addor and Melsen 2019; Burt and McDonnell 2015), something already reflected in highly biased observational networks, e.g. streamflow gauging stations (Krabbenhoft et al. 2022). Studies on hydrological hazards, such as floods and droughts, show a strong bias towards wealthy regions, often in strong contrast to the most impacted regions because of such extremes have on society (Stein et al. 2024). Partly, this bias is likely related to researchers from wealthier countries being more likely to afford the publishing fees in

peer-reviewed journals, while there might be a large amount of grey literature and studies on regional groundwater models in less economically developed regions. Furthermore, this bias can be potentially linked to limited local observations, training and teaching capacities and access to computational facilities. Although the groundwater modelling community has been slow to address this issue, the time has come to confront its shortcomings. Under-represented regions serve as blind spots that impede the ability to understand the present and prepare for the future in an increasingly interconnected world (Wilby 2019). A related challenge is the under-representation of researchers from marginalised regions and communities. Local capacity-building is an often-cited strategy to address both challenges (Scheihing et al. 2022), but too often high-impact research excludes local researchers (Minasny et al. 2020; North et al. 2020; Tavernier et al. 2023).

Sharing the knowledge created through building, running, and evaluating groundwater models is not yet common within the groundwater community, which can be attributed to multiple related reasons. Many groundwater models are built with proprietary software (Zipper et al. 2022) and/or contain private input data and information (Zipper et al. 2019). In such cases, these groundwater models cannot be made open source and fully accessible. Furthermore, groundwater models are often developed for site-specific investigations and are rarely published in peer-reviewed journals. Increasing the visibility and discoverability of such groundwater models may increase the chances of reusability and collaboration while safeguarding sensitive data.

To address spatial bias in published models and promote access to local-to-regional-scale models, this study promotes that groundwater models (and publications thereof) need to incorporate the FAIR (findable, accessible, interoperable, and reusable) principle (Stall et al. 2017). FAIR groundwater models can better accommodate research that spans model scales, enables more efficient and accessible knowledge exchange within the groundwater modelling community, and avoids duplication of efforts (Reinecke et al. 2022). FAIR and open-source data are becoming a community standard and are often required for publications and grants by journals and funding agencies (Reinecke et al. 2022). Promoting the FAIR principle within the groundwater modelling community will contribute to changing the current incentive structures in the academic system that can hinder commongood activities such as model and data sharing (Verbeke 2023). Sharing groundwater model input data and results is becoming easier with a growing number of freely accessible storage services online (such as HydroShare, Zenodo, or PANGAEA). Therefore, establishing community standards for data sharing is crucial at this stage and can help groundwater modellers share their models and research. In recent years, the groundwater modelling field has undergone a steady growth in publication rate (Jia et al. 2020). This can metaphorically increase the number of needles in an evergrowing haystack of models (Stein et al. 2022).

GroMoPo goals and overview

A community-driven initiative called Groundwater Model Portal (GroMoPo) was initiated to help promote the adoption of FAIR protocol in groundwater modelling by collecting and distributing groundwater models via an open-source online platform (Zipper et al. 2023). GroMoPo is not solely a platform for sharing software and modelling code such as previous attempts to create global hydrological or hydrogeological databases (Wagener et al. 2004). Instead, GroMoPo provides an information-sharing point for the wider groundwater modelling community where documentation about model setup, procedures, and goals is stored and shared to hopefully attract a wider audience and help promote uniform standards and practices in groundwater modelling. Groundwater modellers, managers, policy-makers, researchers, and educators can all potentially benefit from GroMoPo by making groundwater models and research more accessible to the wider public (Fig. 1). GroMoPo can help connect model builders and model users throughout the global groundwater community. GroMoPo can also serve as an educational tool through direct integration into the course material and by providing example models for educators and students worldwide. Furthermore, GroMoPo may provide a gateway into groundwater modelling for other scientific fields and lead to increased interdisciplinary research in future work.

The GroMoPo database is created by manually extracting metadata from over 450 groundwater model reports and articles (as of December 2024). Initially, the metadata were gathered from a dataset of approximately 150 studies collected by the GroMoPo team. This dataset was expanded further through a systematic search using the Web of Science search engine. For more details, refer to Zipper et al. (2023). All but a few studies were added to the GroMoPo database by the GroMoPo team to kick-start the initiative. In the future, the GroMoPo initiative aims to engage the groundwater modelling community by encouraging authors to upload information themselves.

New database entries can be added via an online form set up within the open-source Streamlit (Streamlit 2025) application (Gromopo 2025 and Zipper et al. 2023). When submitting information about a groundwater model, the new database entry is automatically submitted to the HydroShare data repository (Hydroshare 2025), hosted by CUAHSI (The Consortium of Universities for the Advancement of Hydrologic Sciences), and the GroMoPo database is updated using a tag created in the form submission. Accordingly, the GroMoPo application allows users to browse through the database by selecting groundwater models from a map-see Figure S1 in the electronic supplementary material (ESM)to visualise the corresponding metadata. There are several metadata attribute themes, ranging from general to technical information (Table 1). Further information and a detailed description of the GroMoPo database can be found in Zipper et al. (2023).

The main focus of this study is to analyse how common trends and biases in groundwater modelling from recent decades are reflected in the GroMoPo database. Additionally,

Fig. 1 Envisioned GroMoPo contributions and potential input from (blue arrows) and benefits to (red arrows) groundwater community and beyond (modified from Zipper et al. 2023)

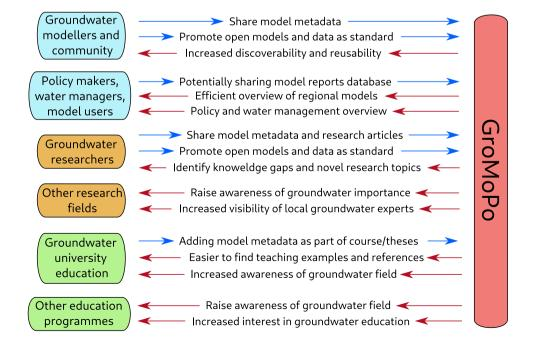


 Table 1
 GroMoPo attribute

 themes and information
 collected through an online

 form

Attribute theme	Information collected					
General information	Author names and contact emails ^a					
	Link to report/article (e.g. DOI) ^a					
	Publication title, abstract and publication year ^a					
	Country of primary model developer or institution and whether the model developer's institute is located in the same country as the model location ^a					
	Model data availability (e.g. report/paper only, input/output publicly available) ^a					
Spatial extent	Bounding box coordinates ^a					
-	Model scale (in km ²)					
Geological information	Dominant geological material in the model domain					
-	Geological data availability					
Model general information	Number of model layers					
e	Temporal extent					
	Maximum model depth					
Model technical information	Numerical code used					
	Model purpose (e.g. climate change scenario)					
	Model calibration					
	Model coupling (e.g. to surface-water model)					

^aIndicates a mandatory field

a conceptualisation of future GroMoPo improvements and goals is presented. To identify trends and biases in the GroMoPo database and in the groundwater community more broadly, a two-fold analysis was conducted. First, model data were aggregated into specific attribute themes (Fig. 2); Table 1 visualises the distribution of the key model attributes. Second, the spatial extent of each groundwater model on GroMoPo is used to correlate model attributes with multiple global datasets to investigate potential biases and trends in the collected groundwater model studies. Socio-economic factors such as gross domestic product (Kummu et al. 2018) (GDP), population density (Center for International Earth Science Information Network - CIESIN - Columbia University 2018) or human development index (Kummu et al. 2018) (HDI) were considered as well as physical factors like observed groundwater-table decline (Kuzma et al. 2023), water-table depth (Fan et al. 2013) (WTD), lithology type (Hartmann and Moosdorf 2012) and climate zone (Beck et al. 2018). The centroid of each model bounding box is used to extract information from global datasets. The spatial distribution of the centroid points overlaid over the global datasets is provided in the ESM (see Figures S3–S5 therein).

Results

Geographical, spatial and temporal distribution of groundwater models

The geographical extent of the collected groundwater models covers predominantly Europe and North and South America, with relatively lower coverage in Africa, Asia and Australia (Fig. 2a). Only nine models currently in the database are from Australia and Oceania, despite Australia and New Zealand having a strong history and expertise in groundwater modelling. Several regions show a high density of groundwater models (e.g. the Netherlands, the Nile Delta, Northern China and the Midwest of the United States of America). These regions are known for relying on groundwater extraction to sustain the regional freshwater demand; however, other groundwater-dependent regions (e.g. Mekong Delta) facing groundwater depletion are not yet represented in GroMoPo, and further data collection efforts are necessary. Figure 3 also highlights differences among continental subregions (defined by the United Nations)-for instance, in Africa, most groundwater model studies are concentrated in the northern and eastern parts of the continent. This hints at a higher reliance on groundwater resources in these areas, particularly in the Nile Delta region. Similarly, in Asia, most groundwater model studies are found in the eastern (e.g. China, Japan) and southern (e.g. India, Pakistan, Iran) subregions. Several subregions around the world have a conspicuously limited number of groundwater model studies, such as middle, western, and southern Africa: Central and Southeast Asia; Central America and the Caribbean; and Eastern Europe. This scarcity may partly stem from gaps in the GroMoPo data collection efforts, despite a strong focus on identifying groundwater model studies in these areas with poor database coverage; furthermore, it underscores the need for enhanced groundwater modelling education, funding, and applications in these underrepresented subregions.

More than half of the articles and reports collected depict groundwater models covering domains between 1001 and 100,000 km² (see Fig. 2b), a scale that can be

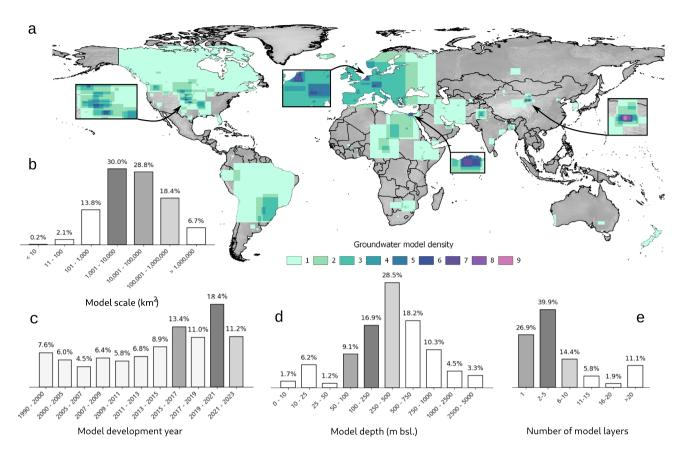


Fig.2 a Global coverage of groundwater models and several attributes inside the GroMoPo database. **b** The most common model scale (km^2) found in groundwater models, **c** the number of groundwater models developed during the last four decades, **d** the most common

depth (meters below sea level) considered in groundwater models, and \mathbf{e} the most common number of groundwater model layers used in groundwater simulations

considered to characterise local-to-regional groundwater flow patterns (Gleeson and Paszkowski 2014). Onequarter of the collected groundwater models consider areas larger than 100,000 km², thus representing supraregional, national, and continental-scale models.

There is a clear trend of an increasing number of groundwater models being developed and published since 2010 (Fig. 3). This could be associated with increased access to more powerful computational facilities, increased Web of Science records allowing more models to be discovered, more efficient and accessible numerical codes and (free) software packages, and/or an accelerating necessity to understand current and future groundwater conditions to secure water supply human consumption and ecological sustainability. The growing focus on groundwater modelling research (Jia et al. 2020) in recent years also highlights the importance and utility of a globally centralised database of groundwater model metadata and related studies.

Knowledge centres and knowledge transfers in groundwater modelling

The primary centres for groundwater modelling, based on the current GroMoPo database, are in Asia, Europe, and North America (Fig. 3). To assess potential knowledge transfer between different regions, a comparison is drawn between the areas being studied and the countries where the institutions conducting the groundwater model studies are based. The findings presented here reveal that approximately 85% of groundwater model studies compiled in GroMoPo were developed locally (Fig. 4).

Trends emerge when examining the 15% of studies that were developed outside their local regions. The subregions with the highest proportion of nonlocally developed groundwater model studies include eastern, middle, and southern Africa, as well as southeastern and western Asia. These subregions also have the lowest overall number of groundwater model studies, highlighting a significant

Continent/Subregion	pre	2000	2000	2005	200	06 2010	201	1 - 2015	2016	- 2020	2020) - 2023	Total
Africa				1	I	5		14		35		11	66
Northern Africa		-		1		2	1	7		16		4	30
Eastern Africa		-		-		1		1	1	7	1	7	16
Middle Africa		-		-	1	1		1		2		-	4
Western Africa		-		-		1	1	5	1	4		-	10
Southern Africa		-		-		-		-	1	6		-	6
Asia	I	6	I	6		19		38		57		27	153
Central Asia		-		-		1		-		-		-	1
Eastern Asia		-		1	L	8		17		13	1	8	47
Southern Asia	1	2	1	2	1	6		11		32		16	69
South-Eastern Asia	1	1		-		-	1	4	1	1	1	3	9
Western Asia	1	3	1	3	1	4	1	6		11		-	27
Americas		28		15		23		27		47	1	6	146
Northern America		26	1	13		18		19		30		2	108
South America	1	1	1	2	1	4	1	7		17	1	4	35
Central America		-		-		1		1		-		-	2
Carribean		1		-		-		-		-		-	1
Europe	1	10	1	9		19		25		21	1	8	92
Northern Europe		4		-		2		4		2		1	13
Eastern Europe		-	1	2		-		1		1		-	4
Western Europe	1	6	1	6		11	1	9	1	9		2	43
Southern Europe		-		1	1	6		11		9	1	5	32
Australia and Oceania		-		-	I	4		1		3		-	9
Australia and New Zealand		1		-		4		1		2		-	8
Micronesia		-		_		-		-		1		_	1

Fig. 3 Number of collected groundwater model studies based on their time of publication and geographical location (per continent and United Nations defined subregions). The size bars represent the percentage of studies published in each time period on continental and subregional scale

knowledge gap in groundwater modelling within these areas (Fig. 3).

Unsurprisingly, the major knowledge centres are also responsible for the highest share of cross-regional groundwater modelling studies. Together, Asia, Europe, and North America account for 80% of these cross-regional studies. This trend can likely be attributed to the significant scientific funding available in Europe and North America for research initiatives beyond their borders.

Socio-economic, environmental and technical patterns in groundwater model development

Groundwater-table decline (Kuzma et al. 2023) and groundwater depletion is a growing issue in many regions worldwide (see Fig. 5). Correspondingly, more than a third of the groundwater model studies on GroMoPo are in regions with medium to extremely high groundwater stress—Kuzma et al. (2023); see Figure S2 in the ESM. The GroMoPo database has a high density of models in regions with the highest groundwater-table decline and groundwater depletion, namely the Midwest and Western USA, the Middle East and the Ganges and Indus basins in the Indian subcontinent, perhaps reflecting a heavier research focus on areas with stressed groundwater resources.

The analysis presented here also illustrates a socioeconomic bias of groundwater models being more likely to be developed for wealthier and more developed regions: most models represent regions with a human development index (HDI)>0.7 and gross domestic product (GDP)>USD 10,000 per capita based on global gridded HDI and GDP data for the year 2015 from Kummu et al. 2018 (Fig. 6b and S3 of the ESM). The number of groundwater model studies located in regions of Africa and East and Southeast Asia is much lower in general, though there are dense clusters of groundwater modelling studies in specific countries like India, China or Ethiopia. This socio-economic bias is expected since regions like North America and Europe have been at the forefront of groundwater modelling development and research (see Figs. 3 and 4). Additionally, costs associated with groundwater monitoring, groundwater modelling, and investment into (and accessibility of) higher education limit groundwater model development in economically impoverished regions. Access to computational facilities and groundwater modelling software licence costs may also play a role in groundwater models being prevalent in wealthier Fig. 4 Summary of groundwater modelling knowledge transfers across continents and subregions

Continent/Subregion	% of regional studies developed abroad (count)	Number of studies developed for other regions (% of all cross-region studies)				
Africa	18% (12)	2 (3%)				
Northern Africa	3% (1)	1 (1%)				
Eastern Africa	31% (5)	1 (1%)				
Middle Africa	75% (3)	-				
Western Africa	10% (1)	-				
Southern Africa	33% (2)	-				
Asia	10% (16)	7 (12%)				
Central Asia	-	-				
Eastern Asia	2% (1)	2 (3%)				
Southern Asia	17% (3)	2 (3%)				
South-Eastern Asia	55% (5)	1 (1%)				
Western Asia	25% (7)	2 (3%)				
Americas	10% (15)	16 (28%)				
Northern America	7% (8)	15 (27%)				
South America	20% (7)	1 (1%)				
Central America	-	-				
Carribean	-	-				
Europe	13% (12)	30 (52%)				
Northern Europe	-	4 (7%)				
Eastern Europe	-	1 (1%)				
Western Europe	11% (5)	19 (33%)				
Southern Europe	21% (7)	6 (10%)				
Australia and Oceania	11% (2)	3 (5%)				
Australia and New Zealand	12% (1)	3 (5%)				
Micronesia	100% (1)	-				

regions, although open-source and free software is widely available. The costs associated with supporting the time of groundwater modellers, whether academic or in industry, to develop and/or publish the models may be an additional challenge.

Furthermore, the analysis presented here shows that most groundwater models on GroMoPo cover relatively uninhabited regions or regions with quite low population density, especially when looking at groundwater models developed in the USA (Fig. 6c and S5 of the ESM). This bias towards rural regions could be linked to groundwater being mostly used for agriculture in more sparsely populated areas, which would also correspond to the regions with higher groundwater head table decline shown in Fig. 5. The low population density bias might be caused by an averaging effect—when a groundwater model that includes a densely populated city also encompasses surrounding rural areas, the overall average population density in the model domain can appear low (see Fig. 2). However, groundwater models in Asia and Europe represent regions with slightly higher population densities, potentially reflecting greater overall population densities in these regions and/or greater depletion associated with nonagricultural uses.

When looking at the distribution of physical attributes (Fig. 4d–f and S6–S7 of the ESM) of the collected ground-water models studies, it is clear that most groundwater

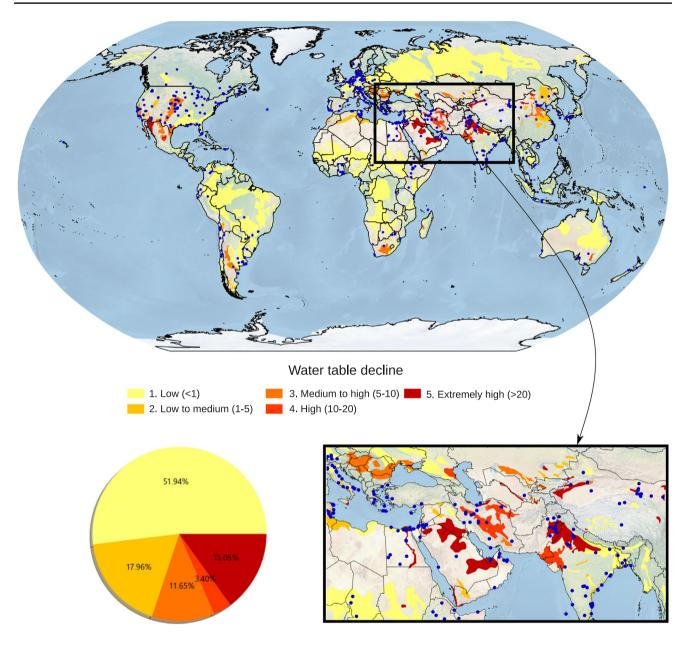


Fig. 5 Location of collected groundwater model studies expressed as blue centroid points of the rectangle bounding boxes shown in Fig. 2 overlaid over estimated water-table decline (Kuzma et al. 2023). The

pie chart shows the percentage of collected groundwater model studies that fall within each estimated water-table decline range

models are in regions with either arid or temperate climate zones with shallow water-table depth and consisting mostly of unconsolidated sediments or multiple geological materials (e.g. mixed lithologies with unconsolidated sediment layers and sedimentary rocks). Groundwater models in regions with volcanic and carbonate systems are under-represented in the current GroMoPo dataset.

The most popular numerical codes applied in groundwater modelling within GroMoPo are the USGS-developed MODFLOW and SEAWAT, being used in more than 80% of the groundwater models collected (Fig. 6g). These numerical

🙆 Springer

codes are open source and therefore provide an excellent opportunity for future input and output groundwater model FAIR data sharing. Amongst other popular numerical codes used in groundwater modelling are the DHI-developed FEFLOW and MIKE-SHE; these, however, are not open source, which might be one reason for their lower usage compared to the USGS-developed numerical codes.

Finally, the analysis presented here shows the main purpose of groundwater modelling studies on GroMoPo is to assess groundwater supply via the availability of groundwater volumes, drawdown levels, etc. (Fig. 6h).

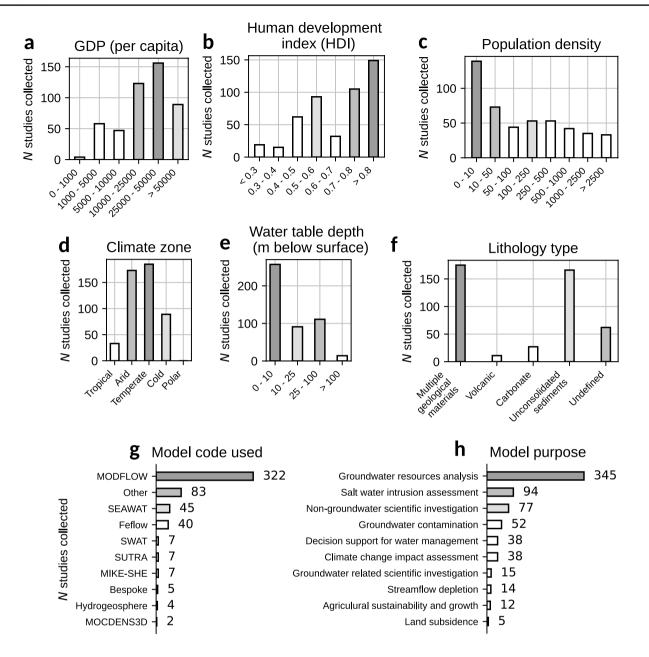


Fig. 6 Socio-economic attributes: **a** GDP (Kummu et al. 2018), **b** HDI (Kummu et al. 2018) and **c** population density (Center for International Earth Science Information Network - CIESIN - Columbia University 2018); and physical attributes: **d** climate zone (Beck et al. 2018), **e** water-table depth (Fan et al. 2013) and **f** lithology type

(Hartmann and Moosdorf 2012) for collected groundwater model studies. The most used numerical codes (g) and model purpose for each study (h) are also shown. More than one model purpose can be identified in one study

Groundwater quality is also a key focus of groundwater modelling studies, with more than 30% of the collected groundwater modelling studies dealing with the effects of saltwater intrusion or groundwater contamination. Other common purposes for groundwater modelling are decision support for water management, general scientific investigations, streamflow depletion, climate change impact assessments, agricultural sustainability and growth, and land subsidence.

Discussion

The process of collecting groundwater model metadata and information from individual reports and articles is an important step towards a better understanding of the use and trends in groundwater modelling. Furthermore, it helps the groundwater community to assess which systems have been characterised with models that provide opportunities for further study.

While trying to avoid geographical bias through a systematic review approach (see Figs. 2 and 3), there is a visible lack of groundwater model studies collected from several regions. This could be caused by a potential lingering bias (despite best efforts) in collecting the groundwater modelling studies, as is suggested by the limited number of groundwater models in Australia, a region considered to be at the forefront of groundwater modelling research and applications. In other regions, such as parts of Africa and Asia, the lack of groundwater models can be linked to lower access to higher education and groundwater modelling experience. These regions are also more likely to collaborate with foreign partners to build groundwater models and assess groundwater resources, especially from Europe or North America. Furthermore, the search was limited to published studies in English only, while local and regional groundwater modelling reports and scientific articles may be published in other languages in regions such as South America or Africa, or exist outside peer-reviewed journals indexed in the Web of Science. There are certainly additional groundwater model studies from economically developing regions that may be published as technical reports or as master theses. Future work on the GroMoPo database will need to confront this bias and should focus on expanding the GroMoPo community beyond its current North American and European membership. The purpose of this study is to facilitate future engagement with government agencies and other entities with large collections of groundwater models to enable bulk imports of their metadata into GroMoPo, although it can be expected that this could propagate the geographical bias already present in the current GroMoPo dataset.

Another factor behind the selection bias could be the financial and physical requirements for groundwater modelling and groundwater use in general. Monitoring wells and modelling software licences impose a significant financial hurdle to the development of groundwater models, and groundwater modelling may be a nonpriority in governmental spending in impoverished regions. Additionally, groundwater modelling expertise is often limited to a small group of experts, which can lead to limited output of groundwater model studies in these regions, and employing such expertise can lead to groundwater modelling representing a substantial expense for groundwater-related projects. In the future development of GroMoPo, it would be of great benefit and interest to bring in local partners (from academic, governmental or private sector) to help populate the database and gain new insights into the current knowledge gaps in groundwater modelling.

One of the main issues encountered during the data collection process was the delineation of the groundwater model study area. Most studies unfortunately did not provide a shapefile with the exact groundwater model boundary, so it was decided to approximate the area covered by expanding a bounding box over the depicted model boundary in a given study or report (see Fig. 3). In the presented analysis, centroids of these bounding boxes were used to explore the relationship between the groundwater model location and various categories such as HDI, GDP or groundwater table drop (see Fig. 4). This simplification can lead to potential errors in the analysis when extracting values from a global raster dataset (e.g. population density). However, most groundwater models collected in this study so far are small, with around 75% of groundwater models covering less than 100,000 km². Therefore, the analysis by centroid points presumably shows a higher degree of certainty than it would over larger groundwater model scales. In future upgrades, GroMoPo will be able to accommodate additional model domain geometries beyond the square bounding extent, where polygons provided with existing model submissions can be visualised instead of their bounding boxes.

The online Streamlit application (Fig. 2) simplifies the collection of groundwater model metadata, making it more efficient and accessible to the entire hydrogeological community. The ambition for GroMoPo is to become a community standard by providing groundwater model developers with a routine method to publish their metadata alongside their academic articles. Currently, completing the form and submitting groundwater model metadata to GroMoPo takes only a few minutes. This minimal commitment can lead to greater visibility, knowledge exchange, and potential collaborations. In the future, the GroMoPo initiative aims to engage scientific journal editors who could encourage authors to submit their groundwater model metadata to GroMoPo before publishing their articles. Additionally, this study will hopefully lead to future collaborations with other international partners (such as IGRAC) to host the GroMoPo platform and help promote the database amongst the larger hydrological, water management, and policymaking community.

The main goal of GroMoPo is to make groundwater models FAIR and accessible to facilitate future groundwater modelling, management, policy-making, research, and education opportunities. This study illustrated how GroMoPo enables analysis of the groundwater modelling metadata and documentation to identify trends and biases in groundwater flow models globally. Collecting several key metadata attributes for more than 450 groundwater models enabled an analysis of the most common practices and parameters in groundwater modelling. Most of the studies collected come from economically developed regions, highlighting a potential knowledge gap in the current GroMoPo version. GroMoPo can contribute to bridging this gap by providing a platform for the groundwater modelling community to exchange experiences and groundwater modelling knowledge worldwide (and hopefully also input data and code in the future), leading to better interoperability and reusability of groundwater models. The open access to GroMoPo can also lead to interesting insights and analyses of groundwater models by any member of the groundwater modelling community with an interest in exploring the database.

This study aspires to ignite interest in collecting groundwater model knowledge and information in the future, and thus help to gain new insights into groundwater modelling as well as connect the individual members of the groundwater modelling community. The GroMoPo initiative would, therefore, like to appeal to the members of the community and invite them to share groundwater model metadata and information. In this way, the groundwater models will be easier to find, access, and share in the future, promoting the FAIR principle, which is becoming the standard across all scientific fields.

Supplementary Information The online version contains supplementary material available at https://doi.org/10.1007/s10040-025-02882-7

Authors Contribution All authors listed contributed to data collection and the writing of this manuscript. The data collection was most notably led by Sacha Ruzzante, Kyle Compare, and Daniel Kretschmer who conducted the systematic search of groundwater model studies. The GroMoPo platform was set up by Kristen Jordan, Robert Reinecke, Kevin M. Befus, Sam Zipper, and Tony Castronova.

Funding information Z and MFPB were supported by the European Research Council Advanced Grant scheme (Grant no. 101019185 – GEOWAT). Initial GroMoPo development was supported by a CUAHSI HydroInformatics Innovation Fellowship to SZ and Kansas Geological Survey computational resources. Funding for TW has been provided by the Alexander von Humboldt Foundation in the framework of the Alexander von Humboldt Professorship, endowed by the German Federal Ministry of Education and Research.

Data Availability The GroMoPo platform is accessible at https:// www.gromopo.org. The complete GroMoPo database is hosted on HydroShare: https://www.hydroshare.org/resource/114b76f89d1c41c 38e0e235443c7544c/.

Code Availability Python code that is used to set up the GroMoPo platform can be found at https://github.com/Gromopo/GroMoPo.

Declarations

Conflict of interest The authors declare that they have no conflict of interest.

Open Access This article is licensed under a Creative Commons Attribution 4.0 International License, which permits use, sharing, adaptation, distribution and reproduction in any medium or format, as long as you give appropriate credit to the original author(s) and the source, provide a link to the Creative Commons licence, and indicate if changes were made. The images or other third party material in this article are included in the article's Creative Commons licence, unless indicated otherwise in a credit line to the material. If material is not included in the article's Creative Commons licence and your intended use is not permitted by statutory regulation or exceeds the permitted use, you will need to obtain permission directly from the copyright holder. To view a copy of this licence, visit http://creativecommons.org/licenses/by/4.0/.

References

- Addor N, Melsen LA (2019) Legacy, rather than adequacy, drives the selection of hydrological models. Water Resour Res 55(1):378– 390. https://doi.org/10.1029/2018WR022958
- Beck HE, Zimmermann NE, McVicar TR, Vergopolan N, Berg A, Wood EF (2018) Present and future Köppen-Geiger climate classification maps at 1-km resolution. Sci Data 5(1):180214. https:// doi.org/10.1038/sdata.2018.214
- Bierkens MFP, Wada Y (2019) Non-renewable groundwater use and groundwater depletion: a review. Environ Res Lett 14(6):063002. https://doi.org/10.1088/1748-9326/ab1a5f
- Burt TP, McDonnell JJ (2015) Whither field hydrology? The need for discovery science and outrageous hydrological hypotheses. Water Resour Res 51(8):5919–5928. https://doi.org/10.1002/2014W R016839
- Center for International Earth Science Information Network CIESIN -Columbia University (2018) Gridded population of the world, version 4 (GPWv4): population density, revision 11 (dataset]}. NASA Socioeconomic Data and Applications Center (SEDAC).https:// doi.org/10.7927/H49C6VHW
- de Graaf IEM, van Beek RLPH, Gleeson T, Moosdorf N, Schmitz O, Sutanudjaja EH, Bierkens MFP (2017) A global-scale twolayer transient groundwater model: development and application to groundwater depletion. Adv Water Resour 102:53–67. https:// doi.org/10.1016/j.advwatres.2017.01.011
- Editorials (1896) Botanical Gazette. JSTOR 22(5):415-416
- Fan Y, Li H, Miguez-Macho G (2013) Global patterns of groundwater table depth. Science 339(6122):940–943
- Gleeson T, Paszkowski D (2014) Perceptions of scale in hydrology: what do you mean by regional scale? Hydrol Sci J 59(1):99–107. https://doi.org/10.1080/02626667.2013.797581
- Gleeson T, Wagener T, Döll P, Zipper SC, West C, Wada Y, Taylor R, Scanlon B, Rosolem R, Rahman S, Oshinlaja N, Maxwell R, Lo M-H, Kim H, Hill M, Hartmann A, Fogg G, Famiglietti JS, Ducharne A et al (2021) GMD perspective: the quest to improve the evaluation of groundwater representation in continental to global scale models. Hydrology. https://doi.org/10.5194/gmd-2021-97
- GroMoPo (2025) Groundwater model portal: collection of groundwater model metadata. https://gromopo.streamlit.app. Accessed 21 Feb 2025
- Hartmann J, Moosdorf N (2012) The new global lithological map database GLiM: a representation of rock properties at the Earth's surface. Geochem Geophys Geosyst 13(12):1–37. https://doi.org/ 10.1029/2012GC004370
- Hydroshare (2025) CUAHSI's online collaboration environment for sharing data, models, and code. https://www.hydroshare.org. Accessed 21 Feb 2025
- Jasechko S, Perrone D (2021) Global groundwater wells are at risk of running dry. Science 372(6540):418–421. https://doi.org/10. 1126/science.abc2755
- Jia X, Hou D, Wang L, O'Connor D, Luo J (2020) The development of groundwater research in the past 40 years: a burgeoning trend in groundwater depletion and sustainable management. J Hydrol 587:125006. https://doi.org/10.1016/j.jhydrol.2020.125006
- Krabbenhoft CA, Allen GH, Lin P et al (2022) Assessing placement bias of the global river gauge network. Nat Sustain 5:586–592. https://doi.org/10.1038/s41893-022-00873-0
- Kummu M, Taka M, Guillaume JHA (2018) Gridded global datasets for Gross Domestic Product and Human Development Index from 1990–2015. Sci Data 5(1):180004. https://doi.org/10.1038/sdata. 2018.4
- Kuzma S, Bierkens MFP, Lakshman S, Luo T, Saccoccia L, Sutanudjaja EH, Beek RV (2023) Aqueduct 4.0: updated decision-relevant

global water risk indicators. World Resources Institute. https://doi. org/10.46830/writn.23.00061

- Lall U, Josset L, Russo T (2020) A snapshot of the world's groundwater challenges. Annu Rev Environ Resour 45(1):171–194. https://doi. org/10.1146/annurev-environ-102017-025800
- Martin LJ, Blossey B, Ellis E (2012) Mapping where ecologists work: biases in the global distribution of terrestrial ecological observations. Front Ecol Environ 10(4):195–201. https://doi.org/10.1890/ 110154
- Minasny B, Fiantis D, Mulyanto B, Sulaeman Y, Widyatmanti W (2020) Global soil science research collaboration in the 21st century: time to end helicopter research. Geoderma 373:114299. https://doi.org/10.1016/j.geoderma.2020.114299
- North MA, Hastie WW, Hoyer L (2020) Out of Africa: the underrepresentation of African authors in high-impact geoscience literature. Earth Sci Rev 208:103262. https://doi.org/10.1016/j.earsc irev.2020.103262
- Reinecke R, Trautmann T, Wagener T, Schüler K (2022) The critical need to foster computational reproducibility. Environ Res Lett 17(4):041005. https://doi.org/10.1088/1748-9326/ac5cf8
- Scheihing KW, Fraser CM, Vargas CR, Kukurić N, Lictevout E (2022) A review of current capacity development practice for fostering groundwater sustainability. Groundw Sustain Dev 19:100823. https://doi.org/10.1016/j.gsd.2022.100823
- Stall S, Robinson E, Wyborn L, Yarmey LR, Parsons MA, Lehnert K, Cutcher-Gershenfeld J, Nosek B, Hanson B (2017) Enabling FAIR data across the earth and space sciences. Eos 98. https://doi.org/ 10.1029/2017EO088425
- Stein L, Mukkavilli SK, Wagener T (2022) Lifelines for a drowning science: improving findability and synthesis of hydrologic publications. Hydrol Process 36(11):e14742. https://doi.org/10.1002/ hyp.14742
- Stein L, Mukkavilli SK, Pfitzmann BM, Staar PWJ, Ozturk U, Berrospi C, Brunschwiler T, Wagener T (2024) Wealth over Woe: global biases in hydro-hazard research. Earth's Future 12:e2024EF004590. https://doi.org/10.1029/2024EF004590
- Streamlit (2025) Python framework for data scientists and AI/ML engineers to deliver dynamic data apps. https://docs.streamlit.io. Accessed 21 Feb 2025
- Tavernier A, Pinto GA, Valenzuela M, Garcia A, Ulloa C, Oses R, Foing BH (2023) Trends in planetary science research in the Puna and Atacama Desert regions: underrepresentation of local scientific institutions? Meteorit Planet Sci 58(4):516–528. https://doi. org/10.1111/maps.13972
- UN-Water (ed) (2022) Groundwater makes the invisible visible. UNE-SCO, Paris

- Verbeke R (2023) FAIR and Open Data require proper incentives and a shift in academic culture. Nature Water 1(1):7–9. https://doi.org/ 10.1038/s44221-022-00012-1
- Verkaik J, Sutanudjaja EH, Oude Essink GHP, Lin HX, Bierkens MFP (2024) GLOBGM v1.0: a parallel implementation of a 30 arcsec PCR-GLOBWB-MODFLOW global-scale groundwater model. Geoscientific Model Dev 17(1):275–300. https://doi.org/10.5194/ gmd-17-275-2024
- Wagener T, Gupta HV, Carpenter K, James B, Vázquez R, Sorooshian S, Shuttleworth J (2004) A hydroarchive for the free exchange of hydrological software Website: http://www.sahra.arizona.edu/ software. Hydro Process 18(2):389–391. https://doi.org/10.1002/ hyp.5216
- Wagener T, Gleeson T, Coxon G, Hartmann A, Howden N, Pianosi F, Rahman M, Rosolem R, Stein L, Woods R (2021) On doing hydrology with dragons: realizing the value of perceptual models and knowledge accumulation. WIREs Water 8(6). https://doi.org/ 10.1002/wat2.1550
- Wilby RL (2019) A global hydrology research agenda fit for the 2030s. Hydrol Res 50(6):1464–1480. https://doi.org/10.2166/nh.2019. 100
- Zipper SC, Stack Whitney K, Deines JM, Befus KM, Bhatia U, Albers SJ, Beecher J, Brelsford C, Garcia M, Gleeson T, O'Donnell F, Resnik D, Schlager E (2019) Balancing open science and data privacy in the water sciences. Water Resour Res 55(7):5202–5211. https://doi.org/10.1029/2019WR025080
- Zipper SC, Farmer WH, Brookfield A, Ajami H, Reeves HW, Wardropper C, Hammond JC, Gleeson T, Deines JM (2022) Quantifying streamflow depletion from groundwater pumping: a practical review of past and emerging approaches for water management. JAWRA J Am Water Resour Assoc 58(2):289–312. https://doi. org/10.1111/1752-1688.12998
- Zipper S, Befus KM, Reinecke R, Zamrsky D, Gleeson T, Ruzzante S, Jordan K, Compare K, Kretschmer D, Cuthbert M, Castronova AM, Wagener T, Bierkens MFP (2023) GroMoPo: a groundwater model portal for findable, accessible, interoperable, and reusable (FAIR) modeling. Groundwater 61(6):764–767. https://doi.org/ 10.1111/gwat.13343

Publisher's Note Springer Nature remains neutral with regard to jurisdictional claims in published maps and institutional affiliations.